

AGENDA SUPPLEMENT (1)

Meeting: Western Area Planning Committee

Place: Council Chamber, County Hall, Trowbridge, BA14 8JN

Date: Wednesday 11 May 2022

Time: 3.00 pm

The Agenda for the above meeting was published on 3 May 2022. Additional documents are now available and are attached to this Agenda Supplement.

Please direct any enquiries on this Agenda to Ellen Ghey, of Democratic Services, County Hall, Bythesea Road, Trowbridge, direct line 01225 718259 x18259 or email Ellen.ghey@wiltshire.gov.uk

Press enquiries to Communications on direct lines (01225)713114/713115.

This Agenda and all the documents referred to within it are available on the Council's website at www.wiltshire.gov.uk

7 PL/2021/06702: Forest and Sandridge C Of E Voluntary Aided Primary School, Cranesbill Road, Melksham, SN12 7GN (Pages 3 - 28)

Committee Presentation

DATE OF PUBLICATION: 5 May 2022





Western Area Planning Committee

11 May 2022

7a) PL/2021/06702 - Forest and Sandridge C Of E Voluntary aided primary school, Cranesbill Road, Melksham, SN12 7GN

The works include an extension to the existing 2 form entry primary school to provide 4 additional classrooms, a new studio space, 2 No. additional group rooms, additional WCs and storage. There are also internal works to the existing nursery space to enable a new reception classroom to be formed. The existing car park is also expanded to respond to an increase in staff numbers.

Recommendation: Approve with Conditions





Site Location Plan

Aerial Photography

Aerial view of School site and immediate surroundings



Existing Site Layout



WIDER SITE CONTEXT



EXISTING EASTERN FLANK WALL ELEVATION OF SCHOOL TO ACCOMMODATE PROPOSED SINGLE-STOREY EXTENSION



EXISTING SCHOOL FLOOR PLAN LAYOUT

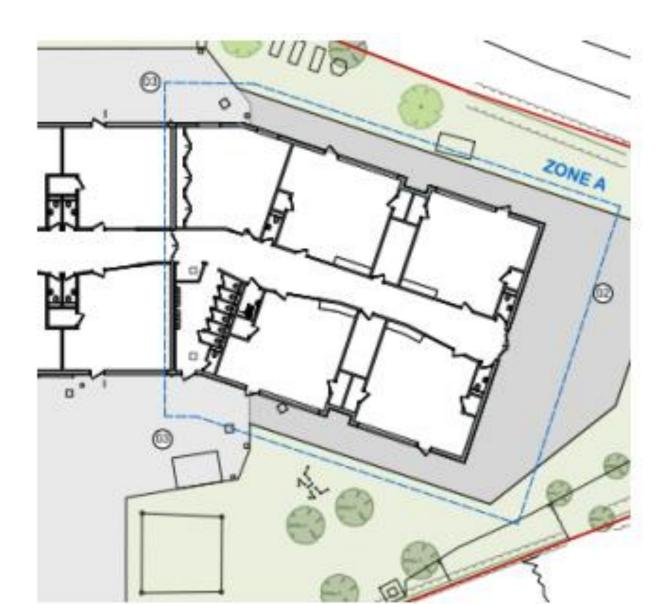


PROPOSED SCHOOL EXTENSION PLAN LAYOUT



Page 10

PROPOSED EASTERN FLANK EXTENSION



PROPOSED ELEVATIONS



Page 12

VIEW TOWARDS THE EXISTING NORTH AND EASTERN CORNER OF SCHOOL WHERE THE EXTENSION IS PROPOSED



HARDSTANDING AREA AND AMENITY GRASS AREA TO EAST OF SCHOOL BUILDING WHERE PROPOSED EXTENSION IS TO BE ERECTED



PROPSOED VISUAL REPRESENTATION OF EXTENSION



PROPSOED CAR PARK EXTENSION TO INCREASE CAR PARKING ON SITE TO 55 SPACES - 33 FOR STAFF AND 22 FOR SHORT STAY PARENTAL/VISITOR SPACES




VIEW OF SCHOOL GATES WITH CAR PARKING TO THE RIGHT BEHIND FENCING



CRANESBILL ROAD FROM CAR PARK ENTRANCE LOOKING EAST TOWARDS CAR PARK EXIT



CRANESBILL ROAD FROM CAR PARK EXIT LOOKING WEST TOWARDS CAR PARK ENTRANCE



SCHOOL CAR PARK WITH DROP OFF POINT INFRONT OF SCHOOL BUILDING



DROPPING OFF POINT IN FRONT OF SCHOOL



PROPOSED CAR PARK EXTENSION VIEWED FROM OPEN SPACE TO WEST



Page 22

PROPOSED CAR PARK EXTENSION BEHIND FENCING AS VIEWED FROM **CRANESBILL ROAD**



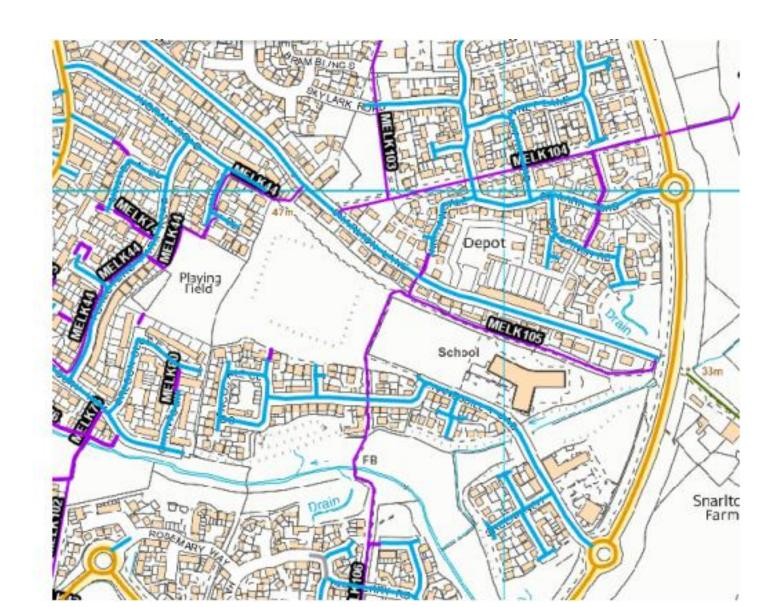
PROPOSED CAR PARK EXTENSION VIEWED FROM EXISTING CAR PARK



VIEW ALONG PEDESTRIAN FOOTPATH LOCATED TO NORTH OF THE SCHOOL AND TO THE REAR OF SNARLTON LANE PROPERTIES



PRoW (PURPLE) AND HIGHWAY ROUTES (BLUE AND YELLOW) NEAR TO THE SCHOOL



PROPOSED SCHOOL EXTENSION PLAN LAYOUT





Western Area Planning Committee

11 May 2022